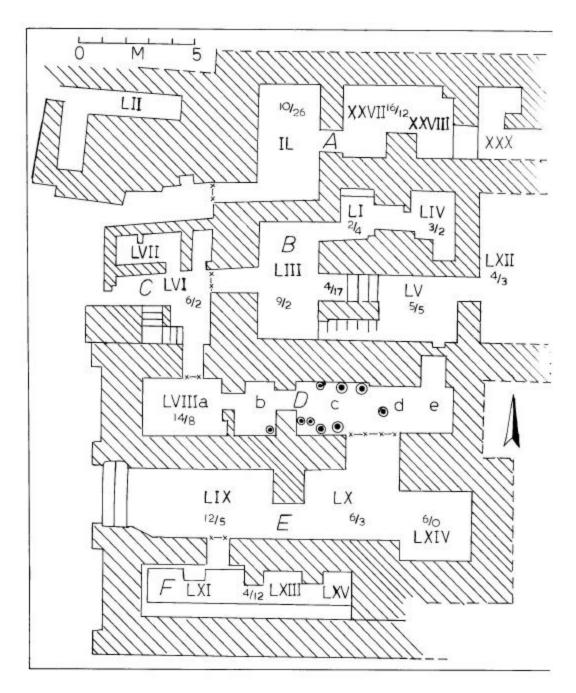
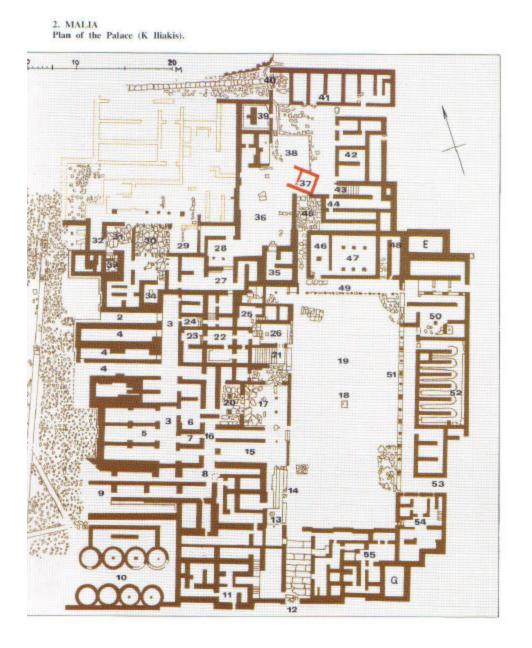
Plate 10 - Floor Plan of Protopalatial Phaistos



"The large letters A-F indicate the architectural units into which the structure is divided. The Roman numerals indicate the excavator's room numbers. The fractions in each room show the room's site as a % of the whole structure., and the amount of pottery vessels found in it as a % of total corpus from the first palace. Thus Room IL, is 10% of palace area and contained 26% of its pottery."

From Branigan: 1987, 246.

Plate 12 - Floor Plan of the Palace of Mallia



12. South Entrance 13. Kernos (XVIII) 14. Grand Staircase 15. Pillar Corridor 16. Complex (XVI 1) 17. Audience Chamber (VII 3) 18. «Bothros» (altar depression) 19. Central Court Two-pillar Crypt (VII 4) Grand Staircuse (VI 8) 22. Complex VI 23. Room VI II 24. Vase Magazine (II 1) 25. Room of the Parther (VI 2) 26. Loggia (VI 1. Anteroom (IV 3) 28. Small Court (IV 2) 29. Light-well (IV 1) 30. Megaron (III 7) 31. Anteriorn (III 1)
32. Room of the Aerobat's
Sword (III 2) 33. Lustral Basin (III 4) 34. Archives (III 8) 35. Tower (V) 36. Court of the Tower 37. Oblique Building (XXIII) 38. North Court Northwest Magazines (XXVIII) 40. North Entrance North Magazines (XXVII)
42. Northeast Magazines (XXIV)
43. Staircase (XXII 1) 44. Magazines (XXII) 44. yaggazates (XXII)
45. Pillar Room (XXII)
46. Anteroom (IX I)
47. Hypostyle Halt (IX 2)
48. Stairease (IX a-b)
49. North Portico

50. Complex X 51. East Portico 52. East Magazines (XI) 53. East Entrance 54 Magazines for Luxur) Goods (XIII)

55. Complexes XIV and XV

L West Court

Modern entrance

3. Corridor (C1-C2) 4. Magazines 5. Magazines

(Complex VIII)

6. Room with Bench (VII 8)

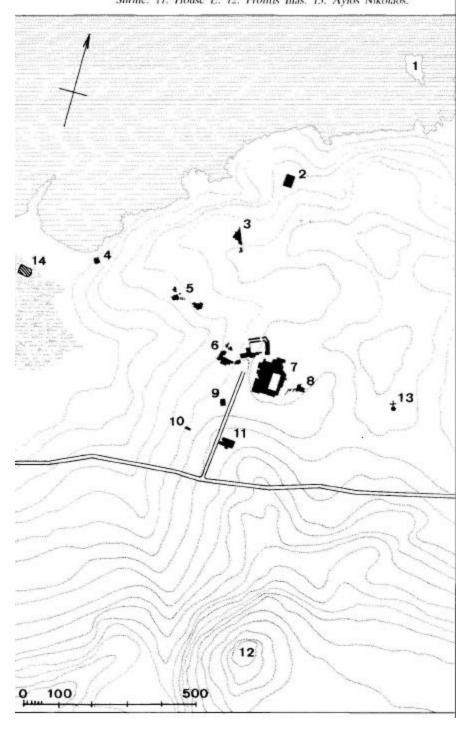
7. Room with Kernos

8. Complex XIX
9. Complex XX
10. Grain Silos
11. Shrine with Annexes
(XVIII)

(From Davaras: 8)

Plate 13 - Mallia and Surrounding Settlements

Map of the Palace area (K. Iliakis). 1. Ayia Varvara. 2 Chrysolakkos. Minoan cemetery. 3. Settlement A. 4. House U. 5. Settlement G. 6. Settlement D. 7. Palace. 8. Settlement Z. 9. House B. 10. Shrine. 11. House E. 12. Profitis Ilias. 13. Ayios Nikolaos.



(From Davaras: 9)

<u>Plate 14 - Types of Writing in Minoan Crete</u>



Linear A Tablet (Left)
(From: Vasilakis: 99)



Linear B Tablet (Left)
(From: Vasilakis: 99)



Clay Bar with hieroglyphic inscription (Left). (From Davaris: 28.)

<u>Plate 15 - Kamares Ware</u>



"Jug decorated with spirals and other curvilinear motifs" (Left)

(From Vasilakis: 71)

"Krater with White Lilies relief" (Right)

(From Vasilakis: 75)






From Doumas, 1983, plate no XI

Plate 21 - Copper Oxhide Ingots




Early Shape (Type 1) ingots from the West Wing of the Palace of Zakros (Left).

From Platon: 1971, 117.



Half of Type 2 Ingot found at Hagia Triada (Left, Plate 1).





Type 1 Ingots found at Tylissos, the second of which has an impressed sign. (Left, Plates 2a - 2d).

(From Gale: 1991, 202-203.)





14th Century "Late Shape" Copper Ingot and other bronze implements from the Uluburun Wreck. The difference in curvature and extended ends is clearly discernible (Right).

From Bass: 1987, 703.




Plate 22 - Bee Pendant from Mallia



(From: Vasilakis: 128).